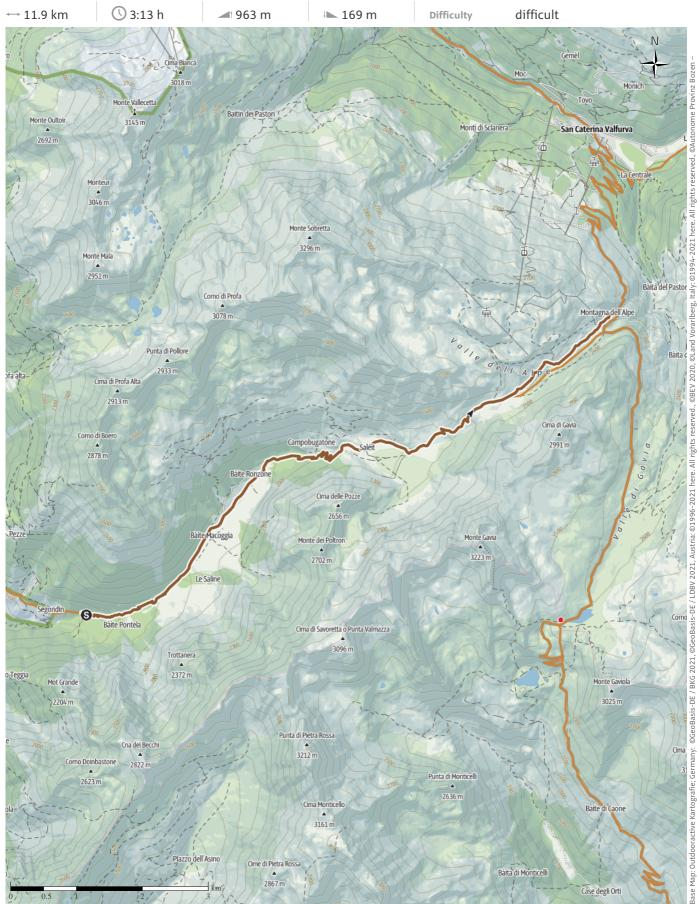


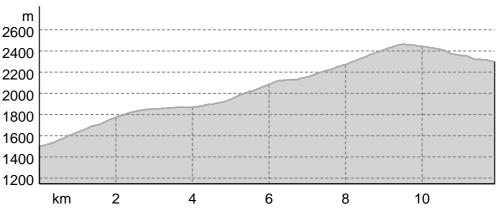
Bormio 360 Mountain Bike - Stage 7 - Rhododendron Trail



Bormio 360 Mountain Bike Stage 7 Rhododendron ...

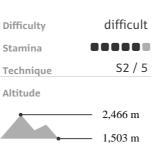
outdooractive





route data

Distance	\longleftrightarrow	11.9	km
Duration	J	3:13	h
Ascent		963	m
Descent		169	m



Best t	im	ne of	ye	ear
JAN		FEB		MAR
A DD		MAV	-	TUN

APR	MAY	JUN
JUL	AUG	SEP
OCT	NOV	DEC

Ratings			
Authors			
Experience			
andscape			

1

E

L

•••••

More route data

Properties	
Multi-stage route	Scenic
Cultural/historical interest	Flora
Summit route	eBike



Comunità Montana Alta Valtellina

Update: March 26, 2024



Source Valtellina Outdoor 23100 Sondrio Sondrio info@valtellinaoutdoor.it

https://www.valtellinaoutdoor.it

The rhododendron is an alpine plant: it blooms up to 2400 metres and from its colouring derives the name 'alpine rose'. As you travel through the Rezzalo Valley, in early summer, you can admire these shrubs with their characteristic pinkish flowers, which dot the route. In particular, in the plain of S. Bernardo, where

the charming little church stands, the blossoming of the rhododendron offers the walker a spectacular view, with the entire slope coloured pink. The flowers are particularly sought after by bees, and since antiquity, honey has been produced from them; the leaves, on the other hand, are used for infusions, decoctions and compresses. In Frontale, the rhododendron flowers are crushed to make a juice called Vin de granfio.

The rhododendron is an alpine plant that blooms up to 2400 meters, and its nickname Rose of the Alps comes from its coloration. Traveling along the Valley of Rezzalo, at the beginning of summer, you can admire these shrubs, which dot the route with their characteristic pinkish flowers. In particular, in the plain of San Bernardo, where a suggestive church stands, flowering rhododendrons offer travelers a spectacular panorama of the entire hillside covered in pink. The flowers are particularly sought after by bees, and the honey produced has been appreciated since ancient

TOP Bormio 360 Mountain Bike Stage 7 Rhododendron ...

outdooractive

times. The leaves, on the other hand, are used for infusions, decoctions, and compresses. In Frontale, the rhododendron flowers were crushed to obtain a juice called Vin de granfio'n'.

Turn-by-turn directions

Starting point / trailhead

Fontanaccia - Malga dell'Alpe **Coordinates:** DD: 46.344840, 10.392203 DMS: 46°20'41.4"N 10°23'31.9"E UTM: 32T 607129 5133304 w3w: ///doubt.keenness.sadly

Point of arrival

Malga dell'Alpe

Turn-by-turn directions Fontanaccia - La Pontela - San Bernardo (Val di Rezzalo) - Alpe Pass - Malga dell'Alpe

How to get there

Parking Fontanaccia

Takeaway route for iPhone and Android



Scan QR code, save this route offline, share with friends and more...

Website https://www.valtellinaoutdoor.it/s/3 vskwp